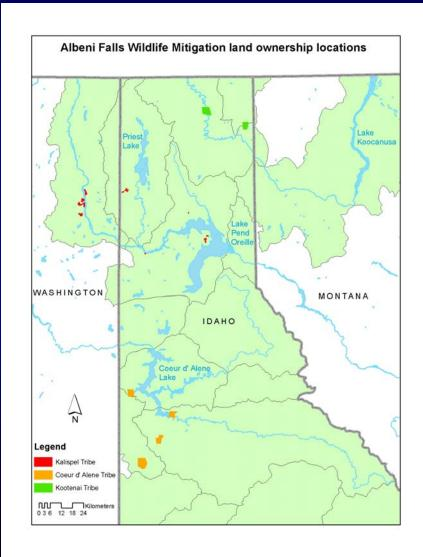
# ALBENI FALLS WILDLIFE MITIGATION PROJECT

- Albeni Falls Work Group
  - Kalispel Tribe of Indians
  - Kootenai Tribe of Idaho
  - Coeur d'Alene Tribe of Indians
  - US Army Corps of Engineers
- Can include USF&WS,
   NRCS, local NGOs, and
   others interested in mitigation
   efforts
- Focuses efforts in three subbasins in order to meet HU
   Goals




## **Key Limiting Factors**

#### Wetland Loss

 Less than 3.3 percent of wetland and deepwater habitat are protected in the project area (Jankovsky-Jones 1997).

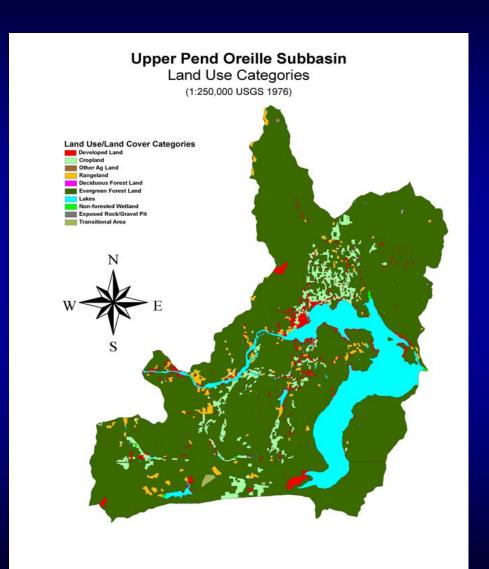


 deciduous forested wetlands have seen significant declines in aerial extent due to inundation and land clearing (Jankovsky-Jones 1997).

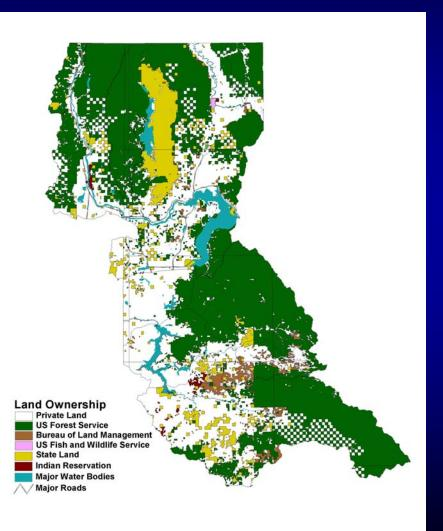


#### Land Use Within the Subbasin

- Development and Habitat Conversion Occur
   Primarily within the Floodplain (On-site/In-kind)
  - Limited Ability to fulfillObligations On-site
  - Necessary to Implement
     Habitat Protection in
     Adjacent Subbasins in
     Order to meet Goals and
     Objectives



## Land Ownership Within Target Subbasins



- Floodplain, Wetland and Riparian Habitat
  - In-Kind Habitat
  - Majority in PrivateOwnership
  - Willing Seller ProjectsPursued
    - » Easement
    - » Acquisition

#### **Project Selection**

- Identify Willing Sellers
- Develop Project Proposal
- Rank Proposals
- Implement High Priority Projects
  - Begin Federal Acquisition Process under guidance of BPA COTRs and Realty Staff
  - Includes ESA Level 1, Federal Appraisal,
     NEPA
- Close Protection Actions

## **Project Planning**

- M & E Data
- HEP data
- GIS Data
- Remote Sensing
- Other Data

Used to develop site specific management plans



### Project Implementation

#### Conservation Approach

- Lands with management plans aimed at conserving present values
- Includes passive management strategies
- Basic Operations and Maintenance approach




### **Project Implementation**

#### Management Approach

 Lands with management plans aimed at restoring and enhancing habitat potential

Includes active management strategies

Includes Operations and Maintenance



### Monitoring and Evaluation

#### Ongoing Efforts

■ HEP is used to determine project crediting to BPA.

All Tribal Albeni Falls Wildlife Projects use the Upper Columbia United Tribes' Wildlife Monitoring and Evaluation Project (UWMEP) to determine project effectiveness beyond crediting.